

Environmental Impact Study

16 Fire Route 94A, Pigeon Lake Municipality of Trent Lakes County of Peterborough

11923811 Canada Inc.

September 2, 2022

The Power of Commitment



Project name		16 FR 94a cottage- Peer Review Response								
Document title		Environmental Impa	act Study 16 Fi	re Route 94A, Pię	geon Lake, Munio	cipality of Trent L	akes			
Project number		12588915								
File name		12588915-01-RPT-	1-16FR94EIS							
Status	Revision	Author	Author Reviewer		Approved for issue					
Code			Name	Signature	Name	Signature	Date			
S4	V2	Ryan, Katherine, Ellingwood, Chris, Zwiers, Stacey Van Allen, Kari	Ellingwood, Chris	C. Cerj	Ellingwood, Chris	C. Cerj	July 15, 2022			
S3	V3	Ryan, Katherine, Ellingwood, Chris, Van Allen, Kari	Ellingwood, Chris	C. Ceij	Ellingwood, Chris	C. Ceij	Septemb er 2, 2022			

GHD

347 Pido Road, Unit 29

Peterborough, Ontario K9J 6X7, Canada

T +1 705 749 3317 | F +1 705 749 9248 | E info-northamerica@ghd.com | ghd.com

© GHD 2022

This document is and shall remain the property of GHD. The document may only be used for the purpose for which it was commissioned and in accordance with the Terms of Engagement for the commission. Unauthorised use of this document in any form whatsoever is prohibited.

Executive Summary

GHD was retained by 11923811 Canada Inc. to complete an EIS for the redevelopment and rezoning of this former resort commercial property to construct a new single-family cottage. The location of which is described as Part of Lot 16, Concession 13 in the Municipality of Trent Lakes, Peterborough County. Street address at #16 Fire Route 94A. Several guiding policies were applicable in this project including the Migratory Birds Convention Act, Endangered Species Act, Provincial Policy Statement (2020), Growth Plan for the Greater Golden Horseshoe (2019), The Township of Galway-Cavendish & Harvey Official Plan (2010) and the County of Peterborough Official Plan (2014).

The main focus of the EIS report was to confirm the extent of any wetland and woodlands, to assess the ecological functions and natural features, to determine if Species at Risk are present and develop appropriate buffers and mitigation measures to prevent/minimize impacts on the development and construction of these features.

GHD biologists attended the site on May 29th and June 16th, 2020 to complete two breeding bird surveys, document vegetation and complete an Ecological Land Classification (ELC) and to search for Species at Risk (SAR) and their habitats. After compiling the data collected, GHD identified no federally, provincially, or regionally significant plant or wildlife species on the site. Additionally, no sensitive vegetation communities were found in the study area.

One unevaluated wetland community was identified adjacent to the subject property in the littoral zone in Pigeon Lake. One probable Significant Wildlife Habitat (SWH) specifically turtle wintering habitat was identified off the south shore of the property.

The construction will occur within the previously disturbed area and will use the existing laneway for access to the site. Minimal tree clearing and limbing will be required. The new cottage is to be constructed no closer than the existing cottage foundation, or greater distance if possible. A Waterloo biofilter septic system is to be located at the base of the peninsula, at more than 30 metres from the shoreline of Pigeon Lake. Five of the 10 existing cabins are to be restored while the other 5 will be removed. A dry-slip boathouse is also proposed; however, its construction does not require planning approvals under the Municipality of Trent Hills OP. No in water works are proposed and therefore, permitting from TSW and DFO are not required.

Based on our analysis no negative impacts are anticipated on the functions of identified natural heritage features provided the client follows recommendations outlined in Sections 5 and 7. GHD's recommendations have been made to address potential impacts to natural heritage features and/or their functions.

i

Contents

1.	Intro	duction			1
	1.1	Backg	round		1
	1.2	Locati	on and Stu	dy Area	1
	1.3	Study	Rationale		2
		1.3.1	Federal L	egislation	2
		1.3.2	Provincia	I Legislation	4
		1.3.3	Local and	Other Regulatory Bodies	5
	1.4	Other	Resources	Referenced	6
		1.4.1	Data Sou	rces	6
		1.4.2	Literature	and Resources	6
	1.5	Descr	iption of De	velopment	6
	1.6	Scope	of Report		6
2.	Study	y Method	S		7
	2.1		al Approac	h	7
	2.2		tudy Metho		7
		2.2.1	•	Site Characteristics	7
		2.2.2	•	cal Inventory	7
			2.2.2.1	Vegetation	7
			2.2.2.2	Birds	8
			2.2.2.3	Other Wildlife	8
			2.2.2.4	Wetlands	8
			2.2.2.5 2.2.2.6	Woodlands Significant Wildlife Habitat (SWH)	8 8
			2.2.2.7	Fish and Aquatic Habitat	9
3.	Surve	ey Result			10
0.	3.1	-		aracteristics	10
	3.2	-	ical Invento		10
	5.2	3.2.1	Vegetatic		10
		5.2.1	3.2.1.1	Level of Effort	10
			3.2.1.2	ELC Code Descriptions	10
		3.2.2	Birds		12
			3.2.2.1	Level of Effort	12
			3.2.2.2	Breeding Bird Surveys	12
			3.2.2.3	Area Searches	12
		3.2.3	Other Wil		13
		3.2.4	Wetlands	nt Wildlife Habitat	13
		3.2.5 3.2.6	Woodland		13
		3.2.0 3.2.7		Aquatic Habitat	13 13
		5.2.1	3.2.7.1	Introduction and Level of Effort	13
			3.2.7.2	Aquatic Habitat Assessments	14
			3.2.7.3	Fish Community	16
4.	Discu	ussion ar	nd Analysis	8	17
			-		

	4.1	Species and Communities	17				
		4.1.1 Vegetation	17				
		4.1.2 Birds	17				
		4.1.3 Other Wildlife	17				
		4.1.4 Fish and Aquatic Habitat	18				
		4.1.4.1 Aquatic Habitat 4.1.4.2 Fish Community	18 18				
	4.2	Natural Features	18				
		4.2.1 Area of Natural and Scientific Interest	18				
		4.2.2 Significant Wildlife Habitat	18				
		4.2.3 Woodland	20				
		4.2.4 Wetlands	20				
5.	Impa	ct Assessment and Recommendations	21				
	5.1	Wetland	21				
	5.2	Vegetation	21				
	5.3	Significant Wildlife	21				
	5.4	Significant Wildlife Habitat	21				
	5.5	Fish and Aquatic Habitat	21				
6.	Polici	es and Legislative Compliance	23				
	6.1	Federal Legislation	23				
	6.2	Provincial Legislation	23				
	6.3	Local and Other Regulatory Bodies	24				
7.	Sum	nary of Recommendations	24				
	7.1	General Recommendations	24				
	7.2	Sediment and Erosion Control	25				
	7.3	Fish and Fish Habitat (DFO measures to protect fish and fish habitat)	25				
	7.4	Concrete Leachate	26				
	7.5	Operation of Machinery	26				
	7.6	Refueling and Spill Response	26				
8.	Conc	lusion	27				
9.	9. References						

Table index

Table 1	Vegetation Surveys – Level of Effort and Environmental Conditions	10
Table 2	Bird Surveys – Level of Effort and Environmental Conditions	12
Table 3	Fish and Aquatic Habitat – Level of Effort and Environmental Conditions	13
Table 4	Aquatic Habitat Zone Description	15
Table 5	Surface Water Quality Results	16
Table 6	List of Candidate SWH and Confirmation of Habitat on Site	19
Table 7	Impact Assessment and Recommendation Summary	22

Figure index

Figure 1 Natural Features, Vegetation Communities, Survey and Constraints

Appendices

- Appendix A Plant Species by Community
- Appendix B List of Significant Plant Species
- Appendix C Bird Status Report by Station
- Appendix D Bird Status Report Comprehensive
- Appendix E Fish Species List for Pigeon Lake
- Appendix F Site Plan

1. Introduction

1.1 Background

GHD has been retained by 11923811 Canada Inc. to complete an Environmental Impact Study (EIS) for proposed cottage removal, reconstruction and new dry boat slip at 16 Fire Route 94A on Part Lot 16, Con 13, Municipality of Trent Lakes and County of Peterborough.

The main trigger for the EIS, was the proximity of the redevelopment to the shoreline of Pigeon Lake. The development application for the site requires the completion of an EIS, as per the Municipality of Trent Lakes Official Plan.

1.2 Location and Study Area

The property is an irregular shape and comprises of approximately 0.65 hectares with approximately 300 meters of frontage (Figure 1). The property is located on a small peninsula and is directly bounded by Pigeon Lake to the east, west and south and an existing residential lot to the north. It is located on the west side of Pigeon Lake and is within the Canadian Shield geological formation. This location falls within Ecoregion 6E. The study area includes the subject property and Pigeon Lake surrounding it.

1.3 Study Rationale

This section identifies federal, provincial, and other regulatory legislation, policies, official plans (OP) and OP amendments that are applicable and relevant to the study area and the immediate vicinity. This includes policies that triggered the study. These documents may identify natural features, Species at Risk and other habitat as well as other features relevant to this study.

1.3.1 Federal Legislation

Migratory Birds Convention Act

The purpose of the Migratory Birds Convention Act (MBCA 1994) is to implement the Convention by protecting and conserving migratory birds, as populations and individual birds, and their nests.

No work is permitted to proceed that would result in the destruction of active nests (i.e., nests with eggs or young birds), or the wounding or killing of bird species protected under the MBCA and/or Regulations under that Act.

Fisheries Act

The purpose of the Fisheries Act, Fish and Fish Habitat Program is to help conserve and protect fisheries and aquatic ecosystems. Specifically, the fish and fish habitat protection provisions are intended to prevent projects taking place in and around fish habitat from causing the death of fish or the harmful alternation, disruption or destruction of fish habitat. In addition, the Act administers relevant provision of the Species at Risk Act.

If death of fish or the harmful alteration, disruption or destruction of fish habitat are likely to result from a project, an authorization is required from the Minister of Fisheries, Oceans and the Canadian Coast Guard as per Paragraph 34.4(2)(b) or 35(2)(b) of the Fisheries Act Regulations.

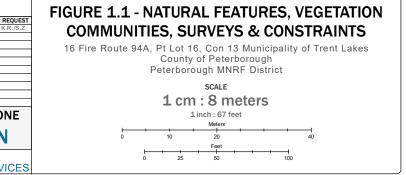


LEGEND	A	1 CUM1-1	Vegetation community	ELC	TYPES (1ST APPROXIMATION)	. 14	1	(C. 4~				REVI	SION & WOF	RK HISTORY		
	Aquatic Habitat Zones		label	ELC CODE	ECOSITE/VEG TYPE DESCRIPTION		() K)) 1	REV.	BY	DATE	DESCRIPTION				P
 Breeding Bird Survey Station (BBS) 	Zone 01	1,045 m² 0.45 ha	Vegetation community area descrption	OAO	Open Aquatic	COUNTY RD 36	1 1	É.	rev-0	W.P. 20	020-08-14	Initial map creation.				K
 Surface Water Quality Survey Station (SWQ) 	Zone 02		Breeding Bird Survey				in har	W.M.								_
_		BBS	Label			* V5 524	R. LAI									
Study Property		SWQ	Surface Water Quality			Contraction of the	y shan o	Bar Same								
		Ond	Survey Label			A		1 Martin Col								
		HZ	Aquatic Habitat Zone			PIGEON	LAKE	t								
			Label			TIGLON	LANL		CONTACT:	Vill Pridhan	n, W P	PROJECT N	0: CA-PET-11214516	ORIGINAL DATE: 2020	08-14 UT	M ZO
CITATIONS						. /		E I	PHONE: 1	.705.878.9	399 x207	PROJE	त्रः Fire Route 94A Cottage	EIS RECENT DATE: 2020	08-14	101
 Composite imagery acquired in 2018. 						$ \rightarrow $			EMAIL:	vill.pridham	n@ghd.com	CLIEI	ı r: Stephen Lennox	REVISION: rev-0	-	18N
 Lee. H.T., W.D. Bakowsky, J. Riley, J. Bo Ontario: First Approximation and Its Appli and Transfer Branch. SCSS Field Guide F 	ication. Ontario Ministry of Natural Resource	rray, 1998. Ecolo es, Southcentral S	gical Land Classification for Southern Science Section, Science Development				int	$\mathbf{\Sigma}$	GHD	GH	ID L	IMITE)	NATURAL RES	OURCES -	SERV
Document Name: Figure 1.1 - Natural Features	s, Vegetation Communities, Surveys and Co	nstraints														

PIGEON LAKE



GEOPDF ENABLED FOR MOBILE USE



www.ghd.com

1.3.2 Provincial Legislation

Endangered Species Act, 2007

The purpose of the Ontario Endangered Species Act (ESA 2007) is to:

- 1. To identify species at risk based on the best available scientific information, including information obtained from community knowledge and aboriginal traditional knowledge.
- 2. To protect species that are at risk and their habitats, and to promote the recovery of species that are at risk.
- To promote stewardship activities to assist in the protection and recovery of species that are at risk. 2007, c. 6, s.
 1.

The ESA clearly defines the five classifications of species status as *extinct, extirpated, endangered, threatened*, or *special concern*, and provides guidelines on the process of species status determination.

General habitat protection is afforded to all species listed as endangered or threatened. General habitat descriptions are technical, science-based documents that have been developed for some of the species that are most likely to be affected by human activity. Further information including a Recovery Strategy or Management Plan is required for each listed species, on a timeline dictated by the species status.

Provincial Policy Statement 2020

The Provincial Policy Statement, enacted May 1st, 2020 (PPS) is the statement of the Ontario government's policies on land use planning. It applies province-wide (in the province of Ontario) and provides provincial policy direction on land use planning. Municipalities use the PPS to develop their official plans and to guide and inform decisions on other planning matters. The PPS is issued under Section 3 of the Planning Act and all decisions affecting land use planning matters 'shall be consistent with' the Provincial Policy Statement (Government of Ontario, 2020).

Portions of Sections 2.1.5-2.1.8 of the Provincial Policy Statement (PPS 2020) apply to this project.

- 2.1.5 Development and site alteration shall not be permitted in:
 - a. significant wetlands in the Canadian Shield north of Ecoregions 5E, 6E and $7E^{1}$;
 - b. significant woodlands in Ecoregions 6E and 7E (excluding islands in Lake Huron and the St.

Marys River)¹.

d. significant wildlife habitat;

2.1.7 Development and site alteration shall not be permitted in habitat of endangered species and threatened species, except in accordance with provincial and federal requirements.

2.1.8 Development and site alteration shall not be permitted on adjacent lands to the natural heritage features and areas identified in policies 2.1.4, 2.1.5, and 2.1.6 unless the ecological function of the adjacent lands has been evaluated and it has been demonstrated that there will be no negative impacts on the natural features or on their ecological functions.

Growth Plan for the Greater Golden Horseshoe, 2019

A Place to Grow: Growth Plan for the Greater Golden Horseshoe 2019 came into effect on May 16, 2019 replacing the Growth Plan for the Greater Golden Horseshoe 2017 (OMMAH 2019). The 2019 Growth Plan for the Greater Golden Horseshoe (GPGGH) is a strategic, long-range, comprehensive and integrated approach to guide future growth in Ontario. It includes planning for infrastructure, land use, economic development and population health (OMMAH 2019). 2019).

The subject property is not within an urban settlement area; as a result, Sections 4.2.2, 4.2.3, and 4.2.4 of the GPGGH 2019 are applicable in the study area.

1.3.3 Local and Other Regulatory Bodies

County of Peterborough Official Plan (consolidated to March 2020)

The County of Peterborough Official Plan has not designated the area with specific zoning (Peterborough County-Public GIS, 2019).

The County of Peterborough requires the completion of an Environmental Impact Assessment as per section 4.1.3.1 as stated below:

4.1.3.1. Development and site alterations within provincially significant wetlands and in significant portions of the habitat of endangered and threatened species is not permitted. However, with the exception of the Oak Ridges Moraine Policy, development or site alteration such as filling, grading and excavating may be permitted within or adjacent to the remaining natural heritage features listed in Section 4.1 of this Plan, provided that it has been demonstrated by an Environmental impact assessment that there will be no negative impacts on the natural features or ecological functions for which the area is identified.

In addition, Section 4.1.3.4 of the Official Plan indicates that development and site alteration will be prohibited from significant wetlands and significant portions of the habitat of endangered and threatened species. It also indicates that development and site alteration will not be permitted in fish habitat except in accordance with provincial and federal requirements. However section 4.1.3.4 also states the following:

Local plans may permit development and site alteration in:

- significant woodlands south and east of the Canadian Shield;
- significant valleylands south and east of the Canadian Shield;
- significant wildlife habitat; and;
- significant areas of natural and scientific interest;

Municipality of Trent Lakes Official Plan (Consolidated to July 2019)

The Municipality of Trent Lakes requires the completion of an Environmental Impact Study as per section 5.1.10.3 as stated below:

b) Where determined by the Municipality, in consultation with the local Conservation Authority, the Ministry of Natural Resources or the County of Peterborough, the Municipality shall require the developer to prepare an Environmental Impact Study (EIS) as part of any proposal for development or site alteration, where potential exists for a negative impact on the natural environmental features, functions and/or adjacent lands.

and

c) The shorelines of the Kawartha Lakes are identified as a significant natural feature within the Township. Special measures should be considered when the Municipality is reviewing development proposals along the shoreline to minimize potential negative impacts on the water quality of the Lakes. These may include measures such as development setbacks, maintaining the natural vegetation and physical characteristics of the shoreline, and effective stormwater management.

1.4 Other Resources Referenced

Prior to field surveys, background information for the study area and surrounding lands from a variety of sources were reviewed to provide context for the setting and sensitivity of the site. Background information sources include:

1.4.1 Data Sources

- Aerial imagery
- OMNRF Land Information Ontario (LIO) database mapping and Natural Heritage Information Centre (NHIC) Make a Map tool (2018)
- Ontario Breeding Bird Atlas data (Bird Studies Canada, 2007)
- Nature Count data (Bird Studies Canada, 2020)
- Ontario Ministry of Natural Resources Aquatic Resource Area, Fish Species List (OMNR, 2012);
- Department of Fisheries and Oceans (DFO) Aquatic Species at Risk Mapping (DFO, 2019)

1.4.2 Literature and Resources

- Natural Heritage Reference Manual (MNRF, 2010)
- Significant Wildlife Habitat Criteria Schedules for Ecoregion 6E. Peterborough, 38pp. (OMNRF, 2015)

1.5 Description of Development

The proposed development is for the removal of 5 existing (decrepit) cabins and the renovation and improvements to, another 5 existing cabins. In addition, a new build of a single-family cottage on the property will also take place. A Waterloo biofilter septic system will be constructed at the base on the peninsula in land from the shoreline. An upland dry slip boathouse has also been proposed (Appendix F). The existing driveway off Fire Route 94A will be utilized for access to the site. No in-water works are proposed.

1.6 Scope of Report

The main focus of this EIS report is to confirm the extent of any natural heritage features; assess the ecological functions and natural features, Species at Risk, and develop appropriate buffers and mitigation measures to prevent/minimize impacts of the development and construction on these features.

2. Study Methods

2.1 General Approach

Our approach to preparation of the EIS will consist of three distinct phases. The first phase includes the collection and review of available background information about the study site. Some of the sources of information compiled are: recent aerial photography, key natural features GIS mapping from the County of Peterborough and the Ontario Ministry of Natural Resources and Forestry (OMNRF), Department of Fisheries and Oceans (DFO) and Official Plan schedules from the Township and County.

Our second phase consisted of site visits in 2020 (June-July) by our terrestrial and aquatic biologists to perform the following tasks:

- Delineate natural features such as wetlands, seepage areas, watercourses, woodlands and sensitive habitats;
- Conduct surveys for breeding birds;
- Survey for significant trees or rare plants;
- Make incidental observations of amphibians, snakes and other wildlife;
- Assess wildlife habitat including wildlife linkages;
- Ascertain whether the habitat of threatened or endangered species is present or absent;
- Examine the composition of the woodland, and particularly any higher quality forest communities;
- Assess the ecological functions of the woodland;
- Assess existing aquatic/shoreline habitat and fish habitat and surface water quality.

The final phase consisted of preparation of the EIS report. This included a review of the development plan, impact assessment and recommendations. Recommendations on the location of the building envelope, septic bed location, buffers/setbacks from the shoreline and natural features and mitigation measures were also included.

2.2 Site Study Methodology

2.2.1 Physical Site Characteristics

Site characteristics were assessed during our field visits. This included general documentation of existing disturbances, age of vegetation cover, access lanes, topography and natural features.

2.2.2 Biophysical Inventory

2.2.2.1 Vegetation

ELC Survey Method

All vegetation encountered in the study area was inventoried during the site visit. Delineation and classification of the vegetation community types was based on the Ecological Land Classification for Southern Ontario (Lee et al., 1998). General notes on disturbance, topography, soil types, soil moisture and state of each community were also compiled. Wetland boundaries were confirmed in the field following the methodologies in the Ontario Wetland Evaluation System Southern Manual, Third Edition (OMNR, 2013 and updates, version 3.2)

Rare, significant or unusual species were searched for. Species significance or rarity on a national, provincial, regional and local level was based on published literature and standard status lists. These included SARA (2019), COSEWIC (2019), COSSARO (2018), Ontario Endangered Species Act (2008), Gartner Lee (1978) and Varga et al. (2000)

2.2.2.2 Birds

Breeding Bird Survey BBS Survey

Bird surveys were conducted following the protocols of the Ontario Breeding Bird Atlas (OBBA) point count methodologies. Two surveys were conducted in the peak season (April 15th-August 15th) approximately 10-15 days apart. All birds seen or heard within the five-minute station period were documented and breeding evidence codes recorded. Surveys were conducted in the early morning. Survey station was established within the central portion of the property and at the northwestern corner of the study area. The location of the survey station is shown on Figure 1

Area Searches

Area searches for birds were conducted while completing other surveys on site. Breeding evidence was noted when possible for each species recorded.

2.2.2.3 Other Wildlife

Incidental Observations

Incidental observations of any other wildlife (e.g., amphibians, reptiles and mammals) encountered while surveyors were on site were recorded. Documentation included notes about the species, location and type of observation (e.g., direct sightings and indirect evidence such as calls, tracks, scat, burrows, dens and browse).

2.2.2.4 Wetlands

Wetland boundaries were determined by GHD biologists certified to conduct wetland evaluations under the Ontario Wetland Evaluation System for Southern Ontario, Third Edition, version 3.3 (OMNR, 2014). Biologists first reviewed recent aerial photographs and available wetland mapping, including MNRF GIS database layers. Subsequently, they walked the entire property, checking plant species, soil type and soil moisture. The boundary of any wetlands found were then delineated in the field using a handheld GPS unit.

2.2.2.5 Woodlands

Significant woodlands area an environmental feature listed under Section 5.1.10.1 (Natural Environmental Features) of the Township of Galway-Cavendish and Harvey Official Plan, which was adopted by the Municipality of Trent Lakes under OPA No.46. However, the Official Plan did not recognize those features and they are not mapped at this time (Section 5.1.10.2 e) Township of Galway-Cavendish and Harvey Official Plan). Woodlands were confirmed on site and their boundaries and functions assessed.

2.2.2.6 Significant Wildlife Habitat (SWH)

SWH Site Assessment

The identification of Significant Wildlife Habitat is completed in several stages. As part of the background review, natural areas in the study area are examined along with aerial photography. A candidate list of SWH criteria/feature is determined. During the field visits searches for evidence of those identified candidate features are conducted and the features assessed.

After the field inventories, GHD biologists analyze the information collected and determine which SWH features were confirmed based on the habitats on site and on the Ecological Land Classification communities present on the subject property, using the criteria for Significant Wildlife Habitat in Ecoregion 6E (2015).

2.2.2.7 Fish and Aquatic Habitat

Aquatic Habitat

Aquatic habitat assessments were conducted using standardized provincial aquatic protocols (OSAP, MTO). Aquatic habitat was quantified and characterized based on local substrate composition, riparian habitat, percent in-water cover and unique features. Assessments were completed by canoe transects and shoreline visual assessments. Water depths were recorded using a hand-held sonar throughout the entire study area.

Surface water quality was collected by GHD biologists during assessments. Measured parameters included dissolved oxygen (mg/L), conductivity (us/cm), total dissolved solids (mg/L) and water temperature (°C) using a handled YSI Pro2030 System. The pH was recorded with a handheld waterproof pH meter and turbidity was recorded with a handheld LaMotte 2020.

Fish Community

Due to the presence of existing fish community data GHD did not conduct fish community sampling. A fish species list was obtained from the Ontario Ministry of Natural Resources and Forestry (OMNR, 2012).

3. Survey Results

3.1 Physical Site Characteristics

The site was irregular in shape and was approximately 0.65 hectares in size with access from 16 Fire Route 94A. This property is currently vacant with several old structures on it including vacant cottages that were formerly utilized as a cabin rental resort. The topography of the site was relatively flat and is adjacent to Pigeon Lake through means of a peninsula. The majority of the property contained abandoned vacant cottages with light tree cover and Pigeon Lake abutting on the east, west, and south sides. The shoreline was rocky with a defined bank.

3.2 Biological Inventories

3.2.1 Vegetation

3.2.1.1 Level of Effort

Vegetation communities within the study area were delineated by GHD biologists following the methodologies described in Section 2.2.2.1. The level of effort and environmental conditions have been summarized in Table 1.

Table 1	Vegetation Surveys – Level of Effort and Environmental Conditions
---------	---

Survey Date	Survey Type	Weather	Start Time	Effort (person hrs.)
May 29, 2020	ELC, wetland delineation, rare species search	18°C, Beaufort wind-2, Cloud cover-5, no precipitation	6:45 am	4 hrs.

3.2.1.2 ELC Code Descriptions

Two vegetation communities were identified within the study area. Each of the communities is described below and illustrated on Figure 1.

A total of 54 plant species were identified during field surveys. The dominant plant species in each community are described below and a complete plant list is found in Appendix A.

Community 1 Unmaintained Area (ELC Code: No code)

The entire upland area of the property made up Community 1. This naturally regenerating area held a large variety of plant species with staghorn sumac (*Rhus typhina*) as the dominant woody species. The site has overgrown since the former resort was abandoned. Eastern white pine (*Pinus strobus*), white birch (*Betula papyrifera*), American elm (*Ulmus americana*) and red oak (*Quercus rubra*) were four of the eight species of trees found growing on this peninsula. Several shrub species were observed within the site and included red-osier dogwood (*Cornus stolonifera*), choke cherry (*Prunus virginiana*) and European buckthorn (*Rhamnus cathartica*). Some small areas of exposed bedrock were present here and were surround by a variety of herbaceous species that included sensitive fern (*Onoclea sensibilis*), wild columbine (*Aquilegia canadensis*), black bindweed (*Polygonum convolvulus*), and western poison ivy (*Rhus rydbergii*).



Photo 1. (Community 1: May 29, 2020)

Community 2 Open Water Aquatic Type (ELC Code: OAO)

Community 2 was identified as the immediate shoreline and the adjacent lake waters. Much of the shoreline was exposed rock outcrop and boulder sized rocks. Some shrubs such as narrow-leaved meadowsweet (*Spireae alba*) and red-osier dogwood were found along the shoreline areas in small patches. The littoral zone was sparsely vegetated but included bullhead pond lily (*Nuphar variegata*), Eurasian watermilfoil (*Myriophyllum spicatum*), and Canada waterweed (*Elodea canadensis*).



Photo 2. (Community 2: May 29, 2020)

3.2.2 Birds

3.2.2.1 Level of Effort

Breeding birds were identified within the study area by GHD biologists according to the methodologies outlined in Section 2.2.2.2. A summary of the level of effort and environmental conditions has been provided in Table 2.

 Table 2
 Bird Surveys – Level of Effort and Environmental Conditions

Survey Date	Survey Type	Weather	Start Time	Effort
May 29, 2020	Breeding Bird Survey	19 C, Beaufort Wind-1, Cloud cover -50%, no precipitation	7:05 a.m.	1.0
June 16, 2020	Breeding Bird Survey	12 C, Beaufort wind-0	6:40 a.m.	1.0

3.2.2.2 Breeding Bird Surveys

A total 33 of breeding bird species were identified during breeding bird surveys on May 29th and June 16th, 2020 (Appendix C). A number of common species typical of mixed forest habitat were detected at the two stations established on the property (Figure 1). Species recorded during surveys included blue jay (*Cyanocitta cristata*), northern flicker (*Colaptes auratus*), red-eyed vireo (*Vireo olivaceus*) and American redstart (*Setophaga ruticilla*). Birds adapted to open shrub habitat were also present here and included gray catbird (*Dumetella carolinensis*), brown thrasher (*Taxostoma rufum*) and chestnut-sided warbler (*Dendroica pensylvanica*).

3.2.2.3 Area Searches

No additional bird species were identified on site in addition to those found during the breeding bird surveys. A summary of the birds identified during all surveys can be found in Appendix D.

3.2.3 Other Wildlife

GHD biologists also kept records of mammal and herpetofauna (amphibians and reptiles) species encountered during their visits to the subject property. Red squirrel (*Sciurus vulgaris*) and eastern chipmunk (*Tamias striatus*) were the only mammal species encountered on the site. No cavities or snags were identified during field investigation that might provide suitable nesting habitat for bats. Similarly, bats were not found in any of the buildings.

Five northern map turtles (*Graptemys geographica*) were observed basking on a small island just off the south shore the site.

3.2.4 Significant Wildlife Habitat

During our SWH candidate review the following were identified as potential SWH: area sensitive bird breeding; waterfowl stopover and staging areas (aquatic); bat maternity colonies; turtle wintering area; and bald eagle and osprey nesting, foraging and perching habitat.

3.2.5 Wetlands

One wetland community (Community 2) was identified on the subject property (Figure 1). The characteristics of this wetland are described in Sections 3.2.1.2 and 4.1.

3.2.6 Woodlands

The property was primarily a regenerating cultural thicket with a few large trees. It did not meet the criteria as significant woodland according to the Significant Woodland Evaluation Criteria and Standards in Table 7-2 of MNR's Natural Heritage Reference Manual (MNRF, 2005).

3.2.7 Fish and Aquatic Habitat

3.2.7.1 Introduction and Level of Effort

The fish and aquatic habitat were assessed on July 10th, 2020 on the subject property which is located on a peninsula extending into Pigeon Lake. Surveys were conducted following the methodologies outlined in Section 2.2.2.7. The level of effort and environmental conditions have been provided in Table 3.

 Table 3
 Fish and Aquatic Habitat – Level of Effort and Environmental Conditions

Survey Date	Survey Type	Weather	Start Time	Effort				
July 10, 2020	Fish and Aquatic Habitat Assessment and Surface Water Quality	5% cloud cover, BWS 0-1, no precipitation, air temperature 28.8 °C and water temperature 28.3 °C.	8:00 a.m.	3.5 (x 2 staff)				
*Note: BWS Beaufort wind scale (Government of Canada, 2017).								

3.2.7.2 Aquatic Habitat Assessments

The study area was classified into two habitat zones both located on the shoreline of Pigeon Lake surrounding the subject property. Habitat zones are determined and differentiated based on presence of barriers, substrate composition, riparian habitat, percent in-water cover and unique features. The habitat zone locations have been illustrated in Figure 1 and attributes have been provided in Table 4. Habitat zones were similar in form and function with the following differential points; substrate composition and in-water cover. Habitat Zone 1 and 2 both had low canopy cover, covering 0-24% of the water's surface and low overhead cover consisting of shrubs, trees, woody debris and non-woody vegetation. Refer to Section 3.2.1 Vegetation Communities for full riparian vegetation details. Biologists noted that there were no watercourses present on the subject property.

Habitat Zone 1 was a 396 m section of the shoreline of Pigeon Lake which wraps around the subject property and includes the shoreline of the two islands also off the east side of the peninsula. Assessments extended out 10m into the littoral habitat (Figure 1). The in-water substrate was mostly composed of boulder, bedrock, gravel and sand. Algae was not present in this habitat zone. The average depth was 0.95 m, In-water cover was composed of submergent vegetation and boulders with some small and large woody debris. (Table 4).




Photo 3: Habitat Zone 1, photo showing Pigeon Lake and riparian habitat, photo facing northeast. (Photo Date: July 10th, 2020).

Habitat Zone 2 was a 36 m section of the shoreline of Pigeon Lake on the east side of the peninsula and extended 10 m into the open littoral habitat (Figure 1). The in-water substrate was mostly composed of fine organics, with some silt and sand. Algae was not present in this habitat zone. The average depth was 0.56m, the in-water cover for this habitat zone was dominated by emergent vegetation, submergent vegetation and some large and small woody debris (Table 4).



Photo 4: Habitat Zone 2, photo showing Pigeon Lake and riparian habitat, photo facing northeast. (Photo Date: July 10th, 2020).

Habitat Zone	Substrate Compositio n (%)	Percent Instream Cover	Percent Canopy Cover (%)	Overhead Cover	Average Water Depth (m)	Average Wetted Width (m)	Zone Length (m)
01	20% bedrock 30% boulder 20% gravel 20% sand	10% large woody debris 10% small woody debris 30% submergent vegetation 20% boulders	0-24	5% trees 5% shrubs 5% woody debris 5% non- woody vegetation	0.95	0-10	396
02	90% fine organics 5% sand 5% silt	5% large woody debris 5% small woody debris 30% submergent vegetation 60% emergent vegetation	0-24	5% trees 5% shrubs 5% woody debris 5% non- woody vegetation	0.56	0-10	36

Table 4 Aquatic Habitat Zone Description

Surface water quality was collected in Habitat Zone 1 (Figure 1) approximately 0.4 m below the surface of the water. A summary of results and information on the parameter specifics has been provided in Table 5.

Table 5 Surface Water Quality Results

Water Quality Parameters	Sample Number	Accepted Parameter Range	
	1		
Date (dd/mm/yy)	10/07/20	N/A	
Time (hh:mm)	9:30 a.m.	N/A	
Weather Conditions	Clear, slight cloud, sunny, no precipitation	N/A	
Sample Depth (m)	0.4	N/A	
Air Temperature (°C)	28.8	N/A	
Water Temperature	28.3	N/A	
Dissolved Oxygen (mg/L)	6.3	5-8	
Total Dissolved Solids (mg/L)	144.30	N/A	
Conductivity (SPC-us/cm)	222.5	N/A	
Salinity (ppt)	0.10	N/A	
рН	8.35	6.5-8.5**	
Turbidity (NTU)	4.14	Normal**	
Phosphorus (ppb)	54	10-50 ppb*	

Note: BWS=Beaufort wind scale (Government of Canada, 2017), N/A= not applicable and/or specific guidelines not available. *Lowest acceptable range for warm water biota (Canadian Council of Ministers of the Environment, 2002). ** Provincial Water Quality Objectives (PWQO) (Energy, 1994).

3.2.7.3 Fish Community

As discussed in Section 2.2.2.3, fish community sampling was not conducted by GHD staff. Existing fish community for the study area was obtained from MNRF (OMNR, 2012) and is discussed in Section 4.1.5.

4. Discussion and Analysis

4.1 Species and Communities

4.1.1 Vegetation

One of the plants identified during the ELC surveys was considered significant on a national, provincial or regional level (SARA, 2019; COSSARO, 2018; Riley, 1989) (Appendix B). Lily-of the -valley (*Convallaria majalis*) is considered regionally rare by Riley (1989). This species has long been planted as a garden plant and is now quite common in much of the region. GHD biologists do not consider this garden escapee as significant.

Additionally, no rare vegetation or sensitive communities were identified on the property.

4.1.2 Birds

None of the bird species detected during GHD's breeding bird surveys were considered to be significant on a national (COSEWIC, 2019) or provincial level (COSSARO, 2018).

Area sensitive species are bird species that require a minimum number of hectares of suitable contiguous habitat to successfully breed. None of the bird species observed during GHD surveys fall into this category (Appendix D).

The Ontario Breeding Bird Atlas (OBBA) records for the 10 km x 10 km square that overlaps the property (17QK03) include nineteen (19) bird species that are considered significant at the federal or provincial level (SARA 2019; COSSARO, 2018). These records are for: least bittern (Threatened), black tern (Special Concern provincially), common nighthawk (Special Concern), eastern whip-poor-will (Threatened), chimney swift (Threatened), red-headed woodpecker (Special Concern), loggerhead shrike (Endangered), bank swallow (Threatened), barn swallow (Threatened), wood thrush (Special Concern provincially, Threatened federally), golden-winged warbler (Special Concern), loggerhead shrike (Endangered), bank swallow (Threatened), barn swallow (Threatened), wood thrush (Special Concern provincially, Threatened federally), golden-winged warbler (Special Concern), concern provincially, Threatened federally), grasshopper sparrow (Special Concern), bobolink (Threatened), eastern meadowlark (Threatened) and evening grosbeak (Special Concern). Many of these records were associated with larger natural features outside of the immediate study area. GHD biologists did not detect any of the noted bird species on the subject property during their site visits. Suitable habitat may be present for barn swallows in the abandoned buildings on site, in particular the abandoned cottage on the southern point.

4.1.3 Other Wildlife

c. The shorelines of the Kawartha Lakes are identified as a significant natural feature within the Township. Special measures should be considered when the Municipality is reviewing development proposals along the shoreline to minimize potential negative impacts on the water quality of the Lakes. These may include measures such as development setbacks, maintaining the natural vegetation and physical characteristics of the shoreline, and effective stormwater management.

GHD Terrestrial and Wetland biologists did not observe any nationally or provincially significant amphibian or mammal species during their field inventories (COSEWIC 2019; SARA 2019; COSSARO 2018). They did, however, detect one significant reptile species: the northern map turtle (*Graptemys geographica*). Northern map turtles are listed as a species of special concern at both the provincial and national levels (COSEWIC 2019; COSSARO 2018). This species is highly aquatic and during the active season is often observed basking on emergent logs, fallen trees and rocks in rivers and lakes. Females usually choose nest sites that: have soft soils (e.g., sand), are in close proximity to the water and have full sun exposure. In the winter, northern map turtles hibernate on the bottom of lakes or rivers in mud, gravel, muck and fractured bedrock.

The Ontario Natural Heritage Information Centre's records for the 1km x 1km square that overlaps the property includes records of Blanding's turtle (*Emydoidea blandingii*) (NHIC 2018). There are also records of Blanding's turtle in the Ontario Reptile and Amphibian Atlas 10km x 10km square that overlaps the property (17QK03 - Ontario Nature 2019). The Blanding's turtle is listed as provincially threatened (COSSARO 2018). The Great Lakes/St. Lawrence Population is also listed as threatened federally (SARA 2019). Blanding's turtles live in wetlands and shallow lakes with clear water and a dense plant population. During the active season, several connected waterbodies may be used. Females lay their eggs in sand, gravel and organic soils as well as in soil-filled crevices in rock outcrops. In the winter, Blanding's turtles hibernate in the mud at the bottom of shallow waterbodies and pools (approximately 1m deep) from late October until the end of April. Suitable breeding/nesting habitat for this species was not detected on, or adjacent to the study site. However, it was thought that habitat suitable for overwintering turtles might be present adjacent the site within the Lake.

4.1.4 Fish and Aquatic Habitat

4.1.4.1 Aquatic Habitat

Pigeon Lake provides direct fish habitat within the subject study area to the fish community. Specifically, the habitat provides sources of hydrological connections, cover and feeding habitat, breeding areas, nutrients and sediments and food supply to fish. These attributes are important for the sustainability of the warm water fish community of Pigeon Lake.

Fish habitat in Ontario is managed federally by the Minister of Fisheries and Oceans Canada and therefore, the Fisheries Act applies to the subject lands. No critical habitat for Aquatic Species at Risk (DFO, 2019) or sensitive spawning habitat was identified within the study area (OMNR, 2012).

As discussed in Section 3.2.4 the substrate in Pigeon Lake varies but was dominated by a mixture of fine organics, boulder, gravel and sand, and during the time of assessments the water colour was clear.

4.1.4.2 Fish Community

The fish community has been provided in Appendix E to provide context for fish habitat value and was obtained from the OMNRF (OMNR, 2012). Generally, Pigeon Lake supports sport and bait fish species that prefer warm water thermal regimes. Cumulatively, 32 fish species have been documented in the lake and are composed of the following families: *Catostomidae, Centrarchidae, Cottidae, Cyprinidae, Esocidae, Fundulidae, Gasterosteidae, Ictaluridae, Lotidae, Percopsidae, Salmonidae and Umbridae.*

The fish community found in Pigeon Lake are common and widely distributed throughout southern Ontario (Appendix E).

4.2 Natural Features

4.2.1 Area of Natural and Scientific Interest

No provincially significant life science Area of Natural and Scientific Interest (ANSI) were identified within 120m of the subject property.

4.2.2 Significant Wildlife Habitat

In the Provincial Policy Statement (2020) wildlife habitat is defined as, "... areas of the natural environment where plants, animals, and other organisms live, and find adequate amounts of food, water, shelter and space needed to sustain their populations." These documents also state, "specific wildlife habitats of concern may include areas where the species concentrate at a vulnerable point in their annual or life cycle; and areas which are important to migratory and non-migratory species."

Significant Wildlife Habitat often occurs within other natural heritage features and areas covered by Policy 2.1 of the Provincial Policy statement (e.g., significant wetlands). Therefore, it has been suggested that identification and evaluation of significant wildlife habitat is best undertaken after other natural heritage features have been identified (Natural Heritage Reference Manual, 2010).

GHD biologists analyzed the information collected from the ecological communities on the subject property using the criteria for Significant Wildlife Habitat in Ecoregion 6E (2015) and confirmed none of the candidate SWH existed on the property. A summary of the habitat criteria is found in Table 6.

Specialized Wildlife Habitat Criteria	Candidate and Confirmed Habitat Criteria	Found-Yes	Found-No
Area Sensitive Bird Species	Interior forest habitat is at least 200m from forest edge habitat		No, habitat did not meet criteria for these species, and
	Presence of nesting or breeding pairs of 3 or more of the listed wildlife specie		none were found during breeding bird surveys.
Waterfowl Stopover and Staging Areas (Aquatic)	Ponds, marshes, lakes, bays, coastal inlets and watercourses used during migration		No, criteria was not confirmed as migration surveys were not conducted.
	An abundant food supply (mostly aquatic invertebrates and vegetation in shallow water)		
	Aggregations of 100 or more listed species for 7 days, results in >700 waterfowl use days		
Bat Maternity Colonies	Maternity colonies found within tree cavities, vegetation and buildings		No, no cavities or snags identified during field investigations.
	Within mature deciduous or mixed forests stands with >10 ha large diameter wildlife trees (>25cm dbh)		
Turtle Wintering Area	For most turtles, wintering areas are in the same general area as their core habitat	Probable-criteria was not confirmed however shallower waters along the south-shoreline	
	Water has to be deep enough not to freeze	might provide suitable overwintering habitat	
	Permanent water bodies, large wetlands		
	Presence of 5 over-wintering Midland painted turtles		
	One or more Northern map turtle or snapping turtle		
Bald Eagle and Osprey Nesting, foraging and perching habitat	Nests are associated with lakes, ponds, river or wetlands along forested shorelines, islands or on structures over water		No active osprey or bald eagle nests observed in the area. Site lacked large trees for nesting or perching.
	Confirm on or more active osprey or bald eagle nests in an area		

 Table 6
 List of Candidate SWH and Confirmation of Habitat on Site

4.2.3 Woodland

NHIC mapping shows the property does not contain woodland. The subject property was dominated primarily by shrubs with a few mature trees located throughout. This site is not considered significant woodland because is not part of a larger contiguous woodland that is defined in the natural heritage system. The wooded areas on site and at the larger landscape level was assessed based on the criteria defined in the Natural Heritage Reference Manual (MNRF, 2005). The main criteria is the percent forest cover in the municipality. The County calculation for woodland cover is approximately 30%. The Township or County of Peterborough has not completed an exercise to delineate and define significant woodland, at this time. According to the manual for a value between 30-60%, any woodland greater than 50 ha is considered significant. The subject property does not meet these criteria.

4.2.4 Wetlands

One wetland community was identified adjacent the subject property, Community 2. This community was the open water aquatic portion of Pigeon Lake. The extent of this wetland could not be determined. However, it was expected to encompass the offshore waters up to the 2 metre depth and the edges of the bays and islands where shoreline wetland plants are present. This wetland has not been evaluated by the MNRF under the Ontario Wetland Evaluation System and therefore was not provincially recognized.

5. Impact Assessment and Recommendations

The following section provides a description of the predicted impacts that may result from the proposed development. It also identifies mitigation measures to be implemented to avoid and/or minimize adverse effects to the natural environment features within or near the project. A full list of mitigation measures has been provided in Section 7.0. A summary of the impact assessment and recommendations is depicted in Table 7.

5.1 Wetland

The wetland in adjacent Pigeon Lake has not been evaluated by MNRF. No impacts are predicted on the shoreline wetland from the redevelopment of the site.

5.2 Vegetation

The resort property has been abandoned for several years. As such there are areas of weedy growth, unmaintained areas and overgrowth of trees and shrubs. In addition, wind/storm damage has resulted some large trees and branches being broken off or falling over completely. Removal of those damaged trees and/or trimming is permitted. This would not have a significant impact on the vegetation cover or the wildlife use of those trees and overgrown areas. Removal of the abandoned cottage buildings will also provide an opportunity to restore the grounds and establish vegetation on those areas. The use of native plantings is encouraged on this property.

5.3 Significant Wildlife

Northern map turtles were present along the shoreline and the small islets. This species will not be impacted by the proposed redevelopment. No shoreline works are proposed that will affect the basking habitat, overwintering habitat, or foraging habitat for this species. Exclusion fencing should be installed around the perimeter of the development prior to turtle active season (April -October) to protect any potential turtles from entering the construction zone.

5.4 Significant Wildlife Habitat

One probable (not confirmed) SWH was identified within the study area, turtle wintering area.

The building envelope proposed will be located in a previously disturbed area and the current driveway will remain in place. No anticipated impacts will be associated with the proposed building envelope. The shores of Pigeon Lake and the adjacent wetland (Community 2) will continue provide suitable overwintering habitat for turtles. These areas have water that is deep enough not to freeze to the bottom and are part of permanent water bodies. The overwintering of turtles could not be confirmed. However, GHD assumed, based on the habitat present and the observation of five basking map turtles nearby, that it is probable that winter hibernation habitat is present here. As mentioned above exclusion fencing for turtles should be installed prior to the active turtle season (April-October) to protect any potential turtles from entering the construction zone. The proposed development will be located no closer to the Lake than the foundation of the existing buildings, with the exception of the dry-slip boathouse.

5.5 Fish and Aquatic Habitat

The shoreline of Pigeon Lake provides direct fish habitat to the fish community. The proposed development will avoid all in-water work and any new dwelling (cottages/houses, septic, garage) locations will not exceed the pre-existing cottage locations to protect the natural feature form and function, with the exception of the dry-slip boathouse.

The new cottage is to be constructed partially within the existing footprint of the southern abandoned cottage at the tip of the peninsula. A 30 metre (100 foot) setback is required from the shoreline of the lake. However as this is a peninsula is less than 35 metres across at the narrowest point, that setback is not possible.

The construction of a new cottage on the same footprint as the existing abandoned cottage is recommended for the building envelope. This is less than 5 metres from the water at the tip. Constructing no closer to the shoreline than the existing foundation is key. Any decks would need to be constructed so as not to include piers or works closer to the shoreline. Building back (north) from the existing foundation is possible but will still be within 10-15 metres of the east and west shorelines. It is recommended that the footprint maximize the buffer from both shorelines to limit potential impacts and construction related impacts.

The dry-slip boathouse will avoid any in-water work, including a marine track into Pigeon Lake. Marine tracks would require project review and potential permitting by TSW and DFO.

The septic system is to be constructed as far from the shoreline as possible. It is recommended that this be located at the base of the peninsula, northern end. This will place the septic system approximately 30 metres from the east and west shorelines. Septic beds can have more of an impact on water quality, so maximizing the setback is important to protecting the water quality of Pigeon Lake.

A detailed sediment and erosion control plan must be approved by the Municipality prior to any construction and be prepared for all construction activities to ensure disturbed soils are not transported off-site into the negatively impacting aquatic life, fish and fish habitat. This includes some temporary silt fence on the east side of the peninsula where the driveway is located to prevent sediment from running off that surface untreated into the lake. Sediment and erosion control measures must also be in place around the dry-boat slip to ensure disturbed soils are not released in Pigeon Lake. All disturbed soils around the boat slip will be stabilized immediately with native seeds.

To protect Pigeon Lake and to ensure the project complies with the PPS and Fisheries Act, recommendations have been provided in Section 7.0 for incorporation into the final site plan.

No significant impacts to fish or fish habitat are anticipated from future redevelopment provided mitigation measures and recommendations are implemented as outlined in this report.

Feature or Function	Impact to Feature or Function	Mitigation	Residual Effect
Unevaluated Wetland	None	None	None
Vegetation	Removal of some hazard trees	None	None
Significant Wildlife – Northern map turtle	None	None	None
Significant Wildlife Habitat-Turtle Wintering Area	None	None	None
Fish and Aquatic Habitat-Pigeon Lake	No anticipated impacts	 Future development (including septic systems) will not exceed the closest point of the existing cottage. Silt fencing installed around perimeter of development envelope and detailed SEC plan, including the dry-slip boathouse. Immediate stabilization of all disturbed soils around the dry-slip boathouse work area with native seed mix. No in-water work Development must comply with DFO Measures to Protect Fish and Fish Habitat and TSW Policies for In-water and shoreline works and related activities (2007). Final detail design to be reviewed by a professional biologist. 	None

Table 7 Impact Assessment and Recommendation Summary

6. Policies and Legislative Compliance

The following section describes how the proposed development will be in conformance with the relevant federal, provincial and other regulatory legislation, policies, official plans and OP amendments that are applicable and relevant to the study area and the immediate vicinity.

6.1 Federal Legislation

Migratory Birds Convention Act

The core breeding period in Ontario for migratory birds under the MBCA for Bird Conservation Region 13 (i.e., the one the subject property lies within) extends from April 15th to August 15th (Environment and Climate Change Canada, 2014). As such clearing of trees and other vegetation for the development cannot occur during this timing window.

Fisheries Act

The project will comply with the Fisheries Act protective provisions of the Fisheries Act by implementing the *DFO Measures to Protect Fish and Fish Habitat* and avoiding all work in and around water. All project undertaking will: prevent the death of fish, maintain riparian vegetation, carry out work on land only, maintain fish passage, ensuring property sediment control, and preventing entry of deleterious substances in water.

In the future if the site plans include any work near or in-water they shall comply with the Fisheries Act and be reviewed by a professional biologist and DFO staff.

6.2 **Provincial Legislation**

Endangered Species Act

No provincially endangered or threatened (COSSARO, 2018) species were identified on the subject property therefore the project complies.

Planning Act and Provincial Policy Statement, 2020

Sections 5 and 7 of this EIS report contain recommendations that would allow the proposed development to proceed in a manner consistent with the Provincial Policy Statement (PPS).

Growth Plan for the Greater Golden Horseshoe, 2019

As the subject property is within ecoregion 6E and is outside of an identified settlement area, any proposal for new development or site alteration within 120m of a key natural heritage feature within the Natural Heritage System for the Growth Plan or a key hydrologic feature requires a natural heritage evaluation that identifies a vegetation protection zone of sufficient width to protect those features and their functions. Key natural heritage features identified included fish habitat and potential significant wildlife habitat (potential turtle wintering area). The proposal involves removing five cottages that are closer to the lake and constructing a new cottage and waterloo biofilter septic are no closer to the water than the current foundation of the southernmost building. This will ensure the existing vegetation protection zone (buffer) remains intact, and is increased in some areas of the site. This buffer shall be left in natural self-sustaining vegetation indigenous to the study area. The proposal also includes a dry slip boathouse; however, planning permissions are not required for its construction. Development will avoid all in-water work and any new dwelling (cottages/houses, septics) locations will not exceed the pre-existing cottage to protect the form and function of natural features, with the exception of the dry slip boathouse.

6.3 Local and Other Regulatory Bodies

County of Peterborough (consolidated to March 2020)

The County of Peterborough Official Plan has not designated the area with specific zoning (Peterborough County-Public GIS, 2020). The official plan does, however, require an Environmental Impact Assessment to demonstrate that there will be no negative impacts on the natural features or ecological functions for which the area is identified. Sections 5 EIS addresses the potentially negative impacts that may occur as a result of the proposed development. Sections 5 and 7 include measures that would allow the proposed development to proceed in a manner consistent with the Peterborough County Official Plan.

Municipality of Trent Lakes Official Plan (Consolidated to July 2019)

c. The shorelines of the Kawartha Lakes are identified as a significant natural feature within the Township. Special measures should be considered when the Municipality is reviewing development proposals along the shoreline to minimize potential negative impacts on the water quality of the Lakes. These may include measures such as development setbacks, maintaining the natural vegetation and physical characteristics of the shoreline, and effective stormwater management.

The EIS includes recommendations regarding setbacks from the lakeshore, maintaining natural vegetation and physical characteristics of the shoreline and other mitigation measures to protect natural features and the water quality of Pigeon Lake.

7. Summary of Recommendations

7.1 General Recommendations

- 1. Prior to any site preparation activities (tree clearing, soil removal, grading, placement of fill) erosion and sediment control measures must be installed along all edges of the construction envelope to ensure sediment laden runoff does not enter interfere with the adjacent lake. The silt fence should be inspected and maintained throughout the construction phase and remain in place until the exposed soils are stabilized and re-vegetated.
- 2. Obtain relevant permits from the County of Peterborough and Municipality.
- 3. Tree clearing occur outside of the breeding bird timing window (April 15th -August 15th).
- 4. The new cottage is not to be constructed any closer to the water than the current foundation of the southernmost building.
- 5. No development, grading, fill or building envelopes are to intrude into this buffer, which shall be left in natural selfsustaining vegetation indigenous to the study area.
- 6. Client to obtain relevant permits from the County of Peterborough and Municipality.
- 7. The construction envelopes must be clearly defined and delineated, and a line staked and clearly marked in the field prior to any construction activities occurring on the site.
- 8. Minimize tree and limb clearing, when possible.
- 9. Any future development will avoid all in-water work and any new dwelling (cottages/houses, septics) locations will not exceed the pre-existing cottage to protect the natural feature form and function.
- 10. Final site plan should be reviewed by a professional biologist. No in-water works have been proposed, if the site plans changes to include any near or in-water works (i.e. marine railway, docks etc.), this EIS must be updated and additional project review and permitting requirements may be required by Trent-Severn Water Way (PCA), the Northern Development Mines Natural Resources and Forestry (NDMNRF) and the Department of Fisheries and Oceans (DFO).

7.2 Sediment and Erosion Control

- 1. A heavy-duty reinforced silt fence will be installed and maintained along development envelope boundary. This line should be surveyed and staked in the field prior to any site preparation activities.
- 2. All sediment and erosion control products will be selected for the site based on the manufacturer's product specifications. Product installation and maintenance will follow the manufactures guidelines.
- 3. All sediment and erosion control measures shall be inspected daily during the construction phase and periodically afterwards to ensure they are functioning properly. The sediment and erosion control measures must be maintained and upgraded as required. Sediment fence shall be checked regularly to ensure they are maintained and working properly. Accumulated silt and debris will be removed from the fence and site after every precipitation event.
- 4. Construction will be undertaken during normal weather conditions, to the extent possible, and will avoid large precipitation events to minimize the risk of sedimentation off-site.
- 5. All disturbed soil will be stabilized with native seed plantings immediately, including any disturbed areas within the watercourse setback associated with the dry-slip boathouse.
- 6. In the event that sediment and erosion control measures are not functioning, the construction supervisor shall order the work to be stopped. No further work shall be carried out until the construction methods and/or the sediment control plan is adjusted to address the sediment/erosion problem(s). Such occurrences should be document by the site inspector and provided to a qualified biologist.

7.3 Fish and Fish Habitat (DFO measures to protect fish and fish habitat)

- 1. No work in or near water to avoid killing fish by means other than fishing.
- 2. No in-water works are proposed, however, if the site plan changes, and near or in-water works are proposed in the future, all near or in-water work must respect MNRF fish timing windows restriction of March 15th to July 15th to protect fish from impacts of works or undertakings during spawning and other critical life history stages. Any potential future in or near water works will be reviewed by TSW and DFO prior to construction.
- 3. Any new development (cottages/houses, septic, garage) locations will not exceed the pre-existing cottage locations, with the exception of dry-slip boathouse. The existing buffer will maintain riparian vegetation between areas of land activity and the high watermark of the shoreline.
- 4. No use of explosives in or near water.
- 5. Should work conditions change such that it is possible that fish or fish habitat may potentially be negatively impacted, all works shall cease until the problem has been corrected or authorization has been obtained from the appropriate authorities.
- 6. Maintain riparian vegetation.
- 7. Carry out all works and activities by avoiding all work in or near water. No placement of fill or the temporary or permanent structures below the high-water mark.
- 8. No disturbance of bank material or building structures in the area than may result in erosion or scouring.
- 9. Always maintain fish passage.
- 10. Prevent soil compaction using mats and pads.
- 11. The Project Manager/Contractor shall not allow any deleterious substances as defined in the Canadian Fisheries Act (such as silt), caused by the work, to enter or re-enter the watercourse or lake. See Sediment and Erosion Control.
- 12. If any future development plans include work near or in water, it is recommended that the project be reviewed by the Department of Fisheries and Oceans (DFO) to ensure it complies with the Fisheries Act.

7.4 Concrete Leachate

- 1. Concrete leachate is alkaline and highly toxic to fish and aquatic life. Measures will be taken to prevent any incidence of concrete or concrete leachate from entering any waterbody.
- 2. Ensure that all works involving the use of concrete, cement, mortars, and other Portland cement or lime-containing construction materials (concrete) will not deposit, directly or indirectly, sediments, debris, concrete, concrete fines, wash or contact water into any waterbody.
- All concrete, sealants or other compounds used for this project shall be utilized according to the appropriate Product Technical Data Sheet, stating guidelines and methods for proper use, and provided by the manufacturer of the product.

7.5 Operation of Machinery

- 1. Check heavy equipment, machinery and tools prior to entering the work site to ensure they are clean, free of leaks, invasive species and noxious weeds.
- 2. All heavy equipment, machinery, and tools required for the work will be regularly inspected and maintained to avoid leakage of fuels and liquids, and will be stored in a manner that prevents any deleterious substance from entering the soil, or nearby any waterbody.
- 3. All heavy equipment, machinery, and tools used or maintained for the purpose of this project will be operated in a manner that prevents any deleterious substance from entering soil, or nearby any waterbody.
- 4. Vehicle and equipment refuelling and/or maintenance shall be conducted within a defined staging area 30 m from any waterbody. If 30 m is not achievable a portable spill containment berm may be used. Portable spill containment berms can be rented by companies such as Wise Environmental Solution Inc. (W.I.S.E, 2017).
- 5. Machinery will not enter any waterbody.

7.6 Refueling and Spill Response

- 1. Construction should be undertaken during normal weather conditions, to the extent possible, and the project shall be designed to appropriate specifications to withstand variable weather conditions.
- 2. Vehicle and equipment refueling shall be conducted on impermeable pads/pans within a defined staging area.
- 3. An emergency spill kit shall be kept at the site in case of fluid leaks or spills from machinery, kit shall be employed immediately should a spill occur. Once a spill (regardless of severity) has been identified, it is the responsibility of the Site Supervisor to ensure that MOE is notified through the Ontario Spill Action Center at 1-800-268-6060, all provincial and federal regulations are to be adhered to. Maintain an adequate supply of clean up materials (spill kits, MSDS, absorbents, containers, caution signs/tape, etc.) readily available on-site.
- 4. Maintain an adequate supply of clean-up materials on-site. Construction crews should be fully trained in their use to ensure timely and effective responses to spill incidents.
- Refueling and maintenance of equipment shall be conducted off slopes and away from water bodies on impermeable pads to allow full containment of spills at a recommended distance of a minimum of 30 meters from the waterway.
- 6. Materials classified as potential contaminants (e.g. paint, primers, gas, oil, degreasers, grout, or other chemicals) will be used a minimum of 30 m from the watercourse.

8. Conclusion

GHD has prepared this Environmental Impact Study to address potential environmental issues associated with an application to develop this property

Based on our analysis, there will be no significant impacts anticipated on the features identified on the site, including wetland and significant wildlife habitat. Negative impact on the functions of identified natural heritage features can be minimized by following the recommendations in Sections 5 and 7. GHD's recommendations have been made to address potential impacts to natural heritage features and/or their functions.

9. References

- Bird Studies Canada. 2007. Atlas of the Breeding Birds of Ontario square summary information sheets. Accessed on the World Wide Web at: https://www.birdsontario.org/atlas/squareinfo.jsp
- Cadman, M. and N. Kopysh. 2001. Ontario Breeding Bird Atlas Guide for Participants. Environment Canada, Ontario Ministry of Natural Resources, Government of Ontario, Human Resources Development Canada. Guelph, 35 pp.
- County of Peterborough. March 2020. County of Peterborough Official Plan 1994 with amendments consolidated to March 2020. Peterborough, 323pp + Schedules
- County of Peterborough. Peterborough County Public GIS. Accessed from the World Wide Web at: https://ptbocounty.geocortex.com/Html5Viewer/Index.html?viewer= PeterboroughPublic. Accessed July 9, 2020.
- COSEWIC. 2019. Canadian Species at Risk, April 2018. Committee on the Status of Endangered Wildlife in Canada. Accessed on the World Wide Web at: https://www.canada.ca/en/environment-climatechange/services/committee-status-endangered-wildlife.html.
- COSSARO. 2018. Government of Ontario. Ontario Regulation 230/08: Species at Risk in Ontario list under the Endangered Species Act, 2007, S.O. 2007, c.6. Accessed from the World Wide Web at: https://www.ontario.ca/laws/regulation/080230.
- DFO. (2019, 09 09). Aquatic Species at Risk Maps. Retrieved from Government of Canada, Fisheries and Oceans Canada: http://www.dfo-mpo.gc.ca/species-especes/sara-lep/map-carte/index-eng.html
- Eakins, R. J. (2019, May 15). Ontario Freshwater Fishes Life History Database. Retrieved from http://ontariofishes.ca/home.htm
- Gartner-Lee Limited. 1978. Environmental Sensitivity Mapping Project. Central Lake Ontario Conservation Authority. Oshawa, Ontario.
- Government of Canada. 2002. Species at Risk Act (S.C. 2002, c. 29). Accessed on the World Wide Web at: http://laws-lois.justice.gc.ca/eng/acts/s-15.3/.
- Government of Canada. 1994. Migratory Birds Convention Act, 1994 (S.C. 1994, c. 22). Accessed on the World Wide Web at: http://laws-lois.justice.gc.ca/eng/acts/m-7.01/.
- Government of Ontario. 2018. Endangered Species Act, 2007, S.O. 2007, c.6. Accessed on the World Wide Web at: https://www.ontario.ca/laws/statute/07e06#BK2
- Lee, H., Bakowsky, W., Riley, J., Bowles, J., Puddister, M., Uhlig, P. and S. McMurray. 1998. Ecological Land Classification for Southern Ontario: First Approximation and its Application. OMNR, South Central Science Section, Science Development and Transfer Branch. SCSS Field Guide FG-02.
- Municipality of Trent Lakes 2013. Notice of Adoption of an Official Plan Amendment (OPA No.46). August 22, 2013. 127pp + Maps.
- OMNR. (2012). Aquatic Resource Area Survey. Peterborough, Ontario: Land Information, Ontario Ministry of Natural Resources.
- Ontario Ministry of Natural Resources and Forest. January 2015. Significant Wildlife Habitat Creitia Schedules for Ecoregion 5E. Accessed on the World Wide Web At: t:https://docs.ontario.ca/documents/4774/schedule-5e-jan-2015-access-ver-final-s.pdf
- Ontario Ministry of Natural Resources. March 2010. Natural Heritage Reference Manual for Natural Heritage Policies of the Provincial Policy Statement, 2005. 2nd Edition. Toronto: Queen's Printer for Ontario. 248pp.
- Ontario Ministry of Natural Resources. 2014. Ontario Wetland Evaluation System Southern Manual 3rd Edition, Version 3.3. Queen's Printer for Ontario. 284pp.
- Ontario Natural Heritage Information Centre. 2019. Make A Natural Heritage Area Map. Accessed from the World Wide Web at:

http://www.gisapplication.lrc.gov.on.ca/mamnh/Index.html?site=MNR_NHLUPS_NaturalHeritage&viewer=NaturalHeritage&locale=en-US.

- Oldham, M.J. 1999. Checklist of the Vascular Plants of Peterborough County. Chapter 6 IN Burke, P.S., C.D. Jones, J.M. Line, M.J. Oldham and P.J. Sorrill 1999. 1998 Peterborough County Natural History Summary. Peterborough Field Naturalists, Natural Heritage Information Centre and Trent University, Peterborough, Ontario, 219 pp.
- Riley, J.L. 1989. Distribution and Status of the Vascular Plants of Central Region. OMNR Central Region.
- SARA (Species at Risk Act). 2019. Government of Canada. 2018. Schedule 1 (Subsections 2(1), 42(2) and 68(2)): List of Wildlife species at risk, Parts 1-4. Accessed on the World Wide Web at: http://www.registrelep-sararegistry.gc.ca/sar/index/default_e.cfm
- W.I.S.E. (2017). Wise Environmental Solutions Inc. Retrieved from http://wiseenv.com/

Appendices

Appendix A Plant Species by Community

APPENDIX A Plant Species by Community

Families and genera for the plant species found in this appendix are listed in taxonomic order. The species are listed alphabetically by scientific name within each genus.

Three standard reference works were used for the botanical nomenclature and taxonomy (Newmaster et. al., 1998; Gleason and Cronquist 1991; Voss 1980; 1985). Other published works for botanical names included; ferns (Cody and Britton 1989); grasses (Dore and McNeill 1980); orchids (Whiting and Catling 1986); shrubs (Soper and Heimburger 1982) and trees (Farrar 1995).

Common Name	Scientific Name	Total		UNITY IBER
			1	2
HORSETAIL FAMILY	EQUISETACEAE			
field horsetail	Equisetum arvense	1	Х	
WOOD FERN FAMILY	DRYOPTERIDACEAE			
sensitive fern	Onoclea sensibilis	1	Х	
PINE FAMILY	PINACEAE			
white spruce	Picea glauca	1	Х	
eastern white pine	Pinus strobus	1	Х	
CYPRESS FAMILY	CUPRESSACEAE			
eastern red cedar	Juniperus virginiana	1	Х	
eastern white cedar	Thuja occidentalis	1	Х	
WATER-LILY FAMILY	NYMPHACEAE			
bullhead pond-lily	Nuphar variegata	1		Х
BUTTERCUP FAMILY	RANUNCULACEAE			
wild columbine	Aquilegia canadensis	1	Х	
tall buttercup	Ranunculus acris	1	Х	
ELM FAMILY	ULMACEAE			
American elm	Ulmus americana	1	Х	
BEECH FAMILY	FAGACEAE			
red oak	Quercus rubra	1	Х	
BIRCH FAMILY	BETULACEAE			
speckled alder	Alnus rugosa	1	Х	
white birch	Betula papyrifera	1	Х	
PINK FAMILY	CARYOPHYLLACEAE			
mouse-eared chickweed	Cerastium fontanum	1	Х	
common chickweed	Stellaria media	1		Х

Total:Number of communities where plant species was recordedX :Plant species recorded

Common Name	Scientific Name	Total		IBER
			1	2
BUCKWHEAT FAMILY	POLYGONACEAE			
black bindweed	Polygonum convolvulus	1	Х	
WILLOW FAMILY	SALICACEAE			
balsam poplar	Populus balsamifera	1	Х	
GOOSEBERRY FAMILY	GROSSULARIACEAE			
prickly gooseberry	Ribes cynosbati	1	Х	
ORPINE FAMILY	CRASSULACEAE			
mossy stonecrop	Sedum acre	1	Х	
ROSE FAMILY	ROSACEAE			
woodland strawberry	Fragaria vesca	1	Х	
choke cherry	Prunus virginiana	1	Х	
rugosa rose	Rosa rugosa	1	Х	
wild red raspberry	Rubus idaeus	1	Х	
PEA FAMILY	FABACEAE			
black medick	Medicago lupulina	1	Х	
red clover	Trifolium pratense	1	Х	
white clover	Trifolium repens	1	Х	
cow vetch	Vicia cracca	1	Х	
WATER-MILFOIL FAMILY	HALORAGACEAE			
Eurasian water-milfoil	Myriophyllum spicatum	1		Х
DOGWOOD FAMILY	CORNACEAE			
red-osier dogwood	Cornus stolonifera	2	Х	Х
SPURGE FAMILY	EUPHORBIACEAE			
cypress spurge	Euphorbia cyparissias	1	Х	
BUCKTHORN FAMILY	RHAMNACEAE			
European buckthorn	Rhamnus cathartica	1	Х	
GRAPE FAMILY	VITACEAE			
Virginia creeper	Parthenocissus inserta	1	Х	
wild grape	Vitis riparia	1	Х	
MAPLE FAMILY	ACERACEAE			
silver maple	Acer saccharinum	1	Х	
CASHEW FAMILY	ANACARDIACEAE			
western poison-ivy	Rhus rydbergii	1	Х	
staghorn sumac	Rhus typhina	1	Х	
CARROT FAMILY	APIACEAE			
Queen-Anne's lace	Daucus carota	1	Х	
MILKWEED FAMILY	ASCLEPIADACEAE			
common milkweed	Asclepias syriaca	1	Х	
PLANTAIN FAMILY	PLANTAGINACEAE			
narrow-leaved plantain	Plantago lanceolata	1	Х	
OLIVE FAMILY	OLEACEAE		~	
white ash	Fraxinus americana	1	Х	
white don	r ruxinuo unionounu			

Common Name	Scientific Name	Total		COMMUNITY NUMBER	
			1	2	
FIGWORT FAMILY	SCROPHULARIACEAE				
butter-and-eggs	Linaria vulgaris	1	Х		
MADDER FAMILY	RUBIACEAE				
cleavers	Galium aparine	1	Х		
HONEYSUCKLE FAMILY	CAPRIFOLIACEAE				
tartarian honeysuckle	Lonicera tatarica	1	Х		
ASTER FAMILY	ASTERACEAE				
common yarrow	Achillea millefolium	1	Х		
large-leaved aster	Eurybia macrophylla	1	Х		
Canada goldenrod	Solidago canadensis	1	Х		
heart-leaved aster	Symphyotrichum cordifolium	1	Х		
common dandelion	Taraxacum officinale	1	Х		
FROG'S-BIT FAMILY	HYDROCHARITACEAE				
Canada waterweed	Elodea canadensis	1		Х	
PONDWEED FAMILY	POTAMOGETONACEAE				
curly-leaved pondweed	Potamogeton crispus	1		Х	
GRASS FAMILY	POACEAE				
orchard grass	Dactylis glomerata	1	Х		
fowl manna grass	Glyceria striata	1	Х		
LILY FAMILY	LILIACEAE				
lily-of-the-valley	Convallaria majalis L.	1	Х		
Canada mayflower	Maianthemum canadense	1	Х		
Total Number of Plant Specie	54		10	6	

Total Number of Plant Specie 54

49 6

Number of Plant Species Per Community

Appendix B List of Significant Plant Species

APPENDIX B List of Significant Plant Species

Plant species observed by NEA with significant status on national, provincial and relevant regional lists are listed with status codes and where applicable the most current year of publication. Three standard reference works were used for the botanical nomenclature and taxonomy (Newmaster et. al., 1998; Gleason and Cronquist 1991; Voss 1980; 1985). Other published works for botanical names included; ferns (Cody and Britton 1989); grasses (Dore and McNeill 1980); orchids (Whiting and Catling 1986); shrubs (Soper and Heimburger 1982) and trees (Farrar 1995).

NATIONAL RANKING	Committee on the	e Status of Endangered Wildlife in Canada (COSEWIC), Government of Canada
	Species at Risk A	Act (SARA), SCHEDULE 1 (Subsections 2(1), 42(2) and 68(2)), Government of Can
PROVINCIAL RANKING	•	n Ontario (COSSARO), Government of Ontario (SRANK), Natural Heritage Information Center, Government of Ont
REGIONAL RANKING	Riley, Simcoe	Riley,1989, Simcoe

STATUS CODES	COSEWIC COSSARO SARA		 Endangered Species Threatened Species Species of Concern 	*Year of Status Publication included in Code
	SRANK	S1 S2 S3	- Extremely Rare - Very Rare - Rare to Uncommon	Other national or provincial codes not listed
	Regional Lists	R RS EXP	 Rare native species Regional significant Extirpated native species 	Other Regional codes not listed

			NATIONAL R	ANKINGS	PROVINCIAL	RANKINGS		REGIO	NAL RAN	KINGS	
Common Name	Scientific Na	ame	COSEWIC	SARA	COSSARO	SRank	Riley, Simcoe				
lily-of-the-valley	Convallaria n	najalis L.					R				
Plants with Ranking	Total: 1	Status List Total	0	0	0		1	0	0	0	0

Appendix C Bird Status Report by Station

APPENDIX C Bird Status Report by Station

Bird species observed by GHD within each survey station are listed in the order followed the American Ornithologists' Union (AOU) Check-list of North American birds (7th edition, 1999, 47th Supplement). Common and scientific nomenclature are based on those used by AOU. Breeding status and breeding evidence code are listed when observed. Any significant status for a species on national and provincial lists is displayed as well as those from relevant regional lists.

List Status :	END - endangered	A wildlife species facing imminent extirpation or extinction.
	END-R -endangered regulated	A wildlife species facing imminent extirpation or extinction in Ontario which has been
		regulated under Ontario's Endangered Species Act (ESA).
	THR - threatened	A wildlife species likely to become endangered if limiting factors are not reversed.
	SC - special concern	A wildlife species that may become threatened or an endangered species because of a
	•	combination of biological characteristics and identified threats.
	YES - Area Sensitive	A wildlife species that requires large areas of suitable habitat in order to sustain their
		population numbers.
	* Other status levels are not dis	nlaved

[•] Other status levels are not displayed

List Sources:	COSEWIC COSSARO SARA Area Sensitive	The Committee on the Status of Endangered Wildlife in Canada, May 2018. The Committee on the Status of Species at Risk in Ontario, June 2018. Species At Risk Act, Schedule 1, Government of Canada, 2018. Significant Wildlife Technical Guide, Appendix C, OMNR, Oct. 2000
	Region 6	Southern Ontario Wetland Evaluation Appendix 11B, Version 3.2, March 2013
(Observed By NEA) (o F -s avai C M -s		especies observed in breeding season in suitable habitat with some evidence of breeding (confirmed, probable or possible as per Ontario Breeding Bird Atlas, 2002). -species observed in breeding season but no evidence of breeding or suitable nest sites ailable on the study site (includes flyovers, migrants and foraging colonial breeders). -species observed outside of breeding season for that species and in area outside of the known breeding range for that species.

Breeding Evidence Code: (Observed By NEA)

OBSERVED

X -species observed in its breeding season (no evidence of breeding).

POSSIBLE BREEDING

- H -species observed in its breeding season in suitable nesting habitat
- S -singing male present, or breeding calls heard, in its breeding season in suitable nesting habitat

PROBABLE BREEDING

- P -pair observed in their breeding season in suitable nesting habitat
- T -permanent territory presumed through registration of territorial song on at least 2days,
 - a week or more apart, at the same place
- D -courtship or display between a male and a female or 2 males, including courtship feeding or copulation
- V -visiting probable nest site
- A -agitated behaviour or anxiety calls of an adult
- B -brood patch on adult female or cloacal protuberance on adult male
- N -nest-building or excavation of nest hole

CONFIRMED BREEDING

DD -distraction display or injury feigning

- NU -used nest or egg shell found (occupied or laid within the period of study)
- FY -recently fledged young or downy young, including young incapable of sustained flight
- AE -adults leaving or entering nest site in circumstances indicating occupied nest
- FS -adult carrying fecal sac
- CF -adult carrying food for young
- NE -nest containing eggs
- NY -nest with young seen or heard

SOURCE: Ontario Breeding Bird Atlas March 2001

Station No.: 1								
AOU Code Common Name	Scientific Name	Observed Breeding Status	Breed Evidence Code	COSEWIC	COSSARO	SARA	Area Sensitive	Region 6
OLO Common Loon	Gavia immer	В	Н				No	
CCO Double-crested Cormorar	Phalacrocorax auritus	В	Х				No	
EGU Herring Gull	Larus argentatus	В	None				No	
THU Ruby-throated Humming	Archilochus colubris	В	Н				No	
EFL Least Flycatcher	Empidonax minimus	В	S				No	
APH Eastern Phoebe	Sayornis phoebe	В	Н				No	
SCFL Great Crested Flycatcher	Myiarchus crinitus	В	Н				No	
EAKI Eastern Kingbird	Tyrannus tyrannus	В	Р				No	
VAVI Warbling Vireo	Vireo gilvus	В	S				No	
REVI Red-eyed Vireo	Vireo olivaceus	В	Р				No	
MCR American Crow	Corvus brachyrhynchos	В	Н				No	
CCH Black-capped Chickadee	Poecile atricapillus	В	Р				No	
OWR House Wren	Troglodytes aedon	В	S				No	
MRO American Robin	Turdus migratorius	В	S				No	
RCA Gray Catbird	Dumetella carolinensis	В	S				No	
RTH Brown Thrasher	Toxostoma rufum	В	S				No	
WA Yellow Warbler	Dendroica petechia	В	S				No	
WA Chestnut-sided Warbler	Dendroica pensylvanica	В	S				No	
WA Blackpoll Warbler	Dendroica striata	В	None				No	
MRE American Redstart	Setophaga ruticilla	В	S				No	
HSP Chipping Sparrow	Spizella passerina	В	Р				No	
OSP Song Sparrow	Melospiza melodia	В	Р				No	
VBL Red-winged Blackbird	Agelaius phoeniceus	В	S				No	
OGR Common Grackle	Quiscalus quiscula	В	Х				No	
OR Baltimore Oriole	Icterus galbula	В	Р				No	
UFI Purple Finch	Carpodacus purpureus	В	None				No	

GHD Bird Status Report by Station Appendix C 12588915 (1) Page3

AMGO American Gol	dfinch	Carduelis tristis	В	Р				No			
No. of Species Observed in Station:	27	No. of Breeding Species Observed in Station:	27		0	0	0	0	0	0	0

Station	No.: 2										
AOU Code	Common Name	Scientific Name	Observed Breeding Status	Breed Evidence Code	COSEWIC	COSSARO	SARA	Area Sensitive	Region 6		
NODO	Mourning Dove	Zenaida macroura	В	Н				No			
NOFL	Northern Flicker	Colaptes auratus	В	Н				No			
LEFL	Least Flycatcher	Empidonax minimus	В	S				No			
GCFL	Great Crested Flycatcher	Myiarchus crinitus	В	S				No			
EAKI	Eastern Kingbird	Tyrannus tyrannus	В	Р				No			
REVI	Red-eyed Vireo	Vireo olivaceus	В	S				No			
BLJY	Blue Jay	Cyanocitta cristata	В	Х				No			
CORA	Common Raven	Corvus corax	В	Х				No			
TRSW	Tree Swallow	Tachycineta bicolor	В	Х				No			
HOWR	House Wren	Troglodytes aedon	В	S				No			
AMRO	American Robin	Turdus migratorius	В	S				No			
GRCA	Gray Catbird	Dumetella carolinensis	В	Р				No			
EUST	European Starling	Sturnus vulgaris	В	CF				No			
YEWA	Yellow Warbler	Dendroica petechia	В	S				No			
SOSP	Song Sparrow	Melospiza melodia	В	S				No			
RWBL	Red-winged Blackbird	Agelaius phoeniceus	В	S				No			
COGR	Common Grackle	Quiscalus quiscula	В	Х				No			
AMGO	American Goldfinch	Carduelis tristis	В	Х				No			
	Species 18 ed in Station:	No. of Breeding Species Observed in Station:	s 18		0	0	0	0	0	0	

TOTAL BIRD SPECIES OBSERVED DURING STATION SURVEYS: 33

Appendix D Bird Status Report - Comprehensive

APPENDIX D Bird Status Report - Comprehensive

Bird species observed by GHD are listed in the order followed the American Ornithologists' Union (AOU) Check-list of North American birds (7th edition, 1999, 47th Supplement). Common and scientific nomenclature are based on those used by AOU. Breeding status and breeding evidence code are listed when observed. Any significant status for a species on national and provincial lists is displayed as well as those from relevant regional lists.

List Status :	END - endangered END-R -endangered regulated	A wildlife species facing imminent extirpation or extinction. A wildlife species facing imminent extirpation or extinction in Ontario which has been regulated under Ontario's Endangered Species Act (ESA).
	THR - threatened SC - special concern	A wildlife species likely to become endangered if limiting factors are not reversed. A wildlife species that may become threatened or an endangered species because of a combination of biological characteristics and identified threats. A wildlife species that requires large areas of suitable habitat in order to sustain their
	YES - Area Sensitive	population numbers.

* Other status levels are not displayed

List Sources:

 COSEWIC COSSARO SARA Area Sensitive	The Committee on the Status of Endangered Wildlife in Canada, May 2018. The Committee on the Status of Species at Risk in Ontario, June 2018. Species At Risk Act, Schedule 1, Government of Canada, 2018. Significant Wildlife Technical Guide, Appendix C, OMNR, Oct. 2000
Region 6	Southern Ontario Wetland Evaluation Appendix 11B, Version 3.2, March 2013

Breeding Status: (Observed By NEA

atus:	B -species observed in breeding season in suitable habitat with some evidence of breeding
y NEA)	(confirmed, probable or possible as per Ontario Breeding Bird Atlas, 2002).
	F -species observed in breeding season but no evidence of breeding or suitable nest sites

available

on the study site (includes flyovers, migrants and foraging colonial breeders).

M -species observed outside of breeding season for that species and in area outside of the known breeding range for that species.

Breeding Evidence Code: (Observed By NEA)

OBSERVED

X -species observed in its breeding season (no evidence of breeding).

POSSIBLE BREEDING

H -species observed in its breeding season in suitable nesting habitat

S -singing male present, or breeding calls heard, in its breeding season in suitable nesting habitat

PROBABLE BREEDING

P -pair observed in their breeding season in suitable nesting habitat

T -permanent territory presumed through registration of territorial song on at least 2days, a week or more apart, at the same place

D -courtship or display between a male and a female or 2 males, including courtship feeding or copulation

V -visiting probable nest site

A -agitated behaviour or anxiety calls of an adult

B -brood patch on adult female or cloacal protuberance on adult male

N -nest-building or excavation of nest hole

CONFIRMED BREEDING

DD -distraction display or injury feigning

NU -used nest or egg shell found (occupied or laid within the period of study)

FY -recently fledged young or downy young, including young incapable of sustained flight

AE -adults leaving or entering nest site in circumstances indicating occupied nest

FS -adult carrying fecal sac

CF -adult carrying food for young

NE -nest containing eggs

NY -nest with young seen or heard

SOURCE: Ontario Breeding Bird Atlas March 2001

AOU Code	Common Name	Scientific Name	Observed Breeding Status	Breed Evidence Code	COSEWIC	COSSARO	SARA	Area Sensitive	Region 6	
COLO	Common Loon	Gavia immer	В	Н				No		
DCCO	Double-crested Cormoran	Phalacrocorax auritus	В	Х				No		
HEGU	Herring Gull	Larus argentatus	В	None				No		
MODO	Mourning Dove	Zenaida macroura	В	Н				No		
RTHU	Ruby-throated Hummingb	Archilochus colubris	В	Н				No		
NOFL	Northern Flicker	Colaptes auratus	В	Н				No		
LEFL	Least Flycatcher	Empidonax minimus	В	S				No		
EAPH	Eastern Phoebe	Sayornis phoebe	В	Н				No		
GCFL	Great Crested Flycatcher	Myiarchus crinitus	В	S				No		
EAKI	Eastern Kingbird	Tyrannus tyrannus	В	Р				No		
WAVI	Warbling Vireo	Vireo gilvus	В	S				No		
REVI	Red-eyed Vireo	Vireo olivaceus	В	Р				No		
BLJY	Blue Jay	Cyanocitta cristata	В	Х				No		
AMCR	American Crow	Corvus brachyrhynchos	В	Н				No		
CORA	Common Raven	Corvus corax	В	Х				No		
TRSW	Tree Swallow	Tachycineta bicolor	В	Х				No		
BCCH	Black-capped Chickadee	Poecile atricapillus	В	Р				No		
HOWR	House Wren	Troglodytes aedon	В	S				No		
AMRO	American Robin	Turdus migratorius	В	S				No		
GRCA	Gray Catbird	Dumetella carolinensis	В	Р				No		
BRTH	Brown Thrasher	Toxostoma rufum	В	S				No		
EUST	European Starling	Sturnus vulgaris	В	CF				No		
YEWA	Yellow Warbler	Dendroica petechia	В	S				No		
CSWA	Chestnut-sided Warbler	Dendroica pensylvanica	В	S				No		
BPWA	Blackpoll Warbler	Dendroica striata	В	None				No		
AMRE	American Redstart	Setophaga ruticilla	В	S				No		
CHSP	Chipping Sparrow	Spizella passerina	В	Р				No		

GHD Bird Status Report-Comprehensive Appendix D 12588915 (1) Page3

AMGO TOTAL SP	American Goldfinch CECIES 33	Carduelis tristis BREEDING SPECIES	В 33	Р	0	0	0	No 0	0	0	0
PUFI	Purple Finch	Carpodacus purpureus	В	None				No			
BAOR	Baltimore Oriole	Icterus galbula	В	Р				No			
COGR	Common Grackle	Quiscalus quiscula	В	Х				No			
RWBL	Red-winged Blackbird	Agelaius phoeniceus	В	S				No			
SOSP	Song Sparrow	Melospiza melodia	В	Р				No			

Appendix E Fish Species List for Pigeon Lake

Appendix EFish Species List for Pigeon Lake

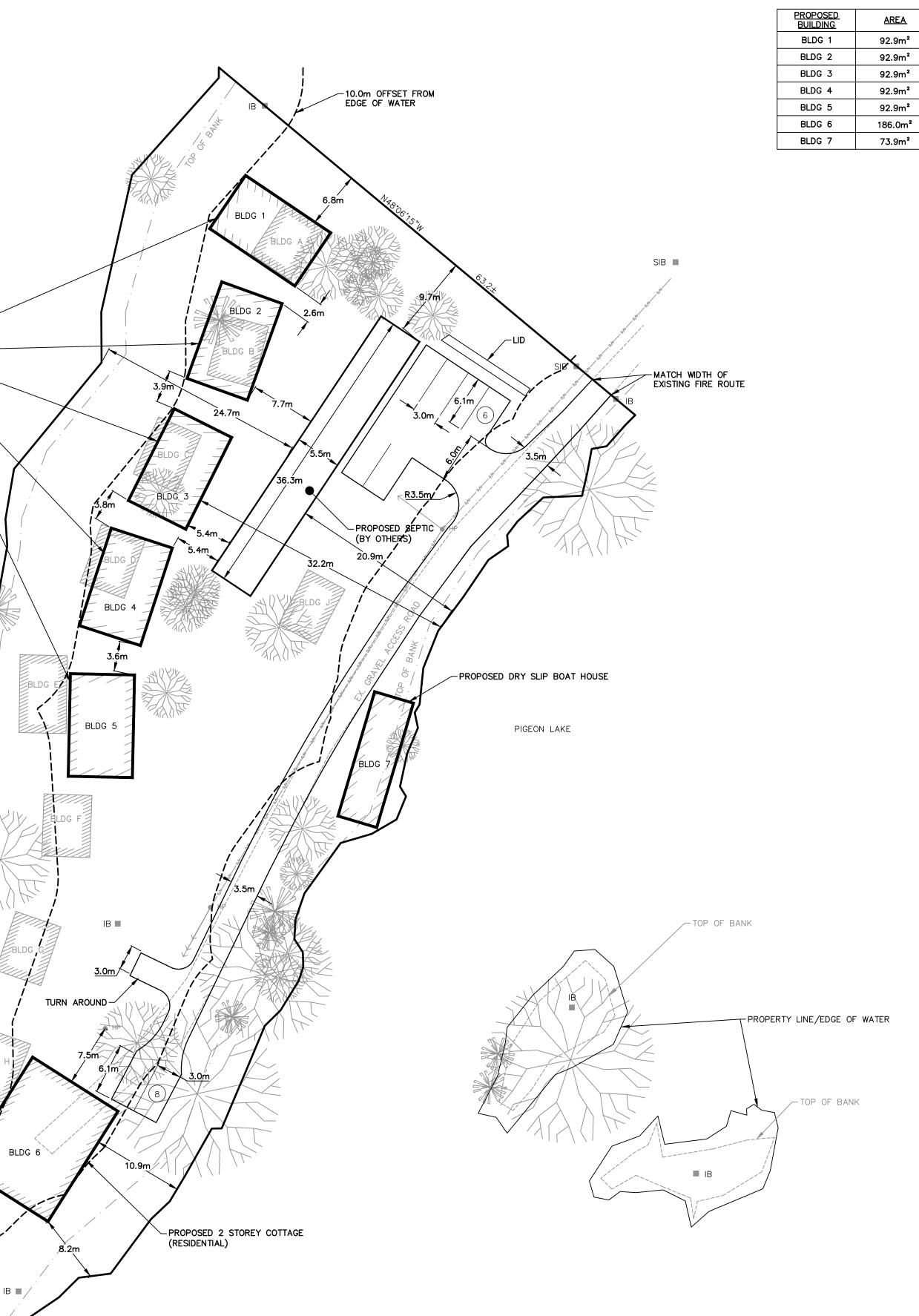
Family	Common Name	Scientific Name	Thermal Regime	Spawning Season
Catostomidae	White Sucker	Catostomus commersonii	Coolwater	Spring (April- June)
	Black Crappie	Pomoxis nigromaculatus	Coolwater	Spring (May- June)
	Bluegill	Lepomis macrochirus	Warmwater	Summer (June-August)
Centrarchidae	Largemouth Bass	Micropterus salmoides	Warmwater	Spring (May- June)
Gentral cinidae	Pumpkinseed	Lepomis gibbosus	Warmwater	Spring- summer (May- August)
	Rock Bass	Ambloplites rupestris	Coolwater	Spring (May- June)
	Smallmouth Bass	Micropterus dolomieu	Coolwater	Spring (May- June)
Cottidae	Mottled Sculpin	Cottus bairdii	Coolwater	Spring (April- May)
	Blackchin Shiner	Notropis heterodon	Coolwater	Summer (June-August)
	Bluntnose Minnow	Pimephales notatus	Warmwater	Summer (June-August)
	Brassy Minnow	Hybognathus hankinsoni	Coolwater	Spring- Summer (May-July)
	Common Carp	Cyprinus carpio	Warmwater	Spring- summer (May- August)
Ourrainide e	Creek Chub	Semotilus atromaculatus	Coolwater	Spring (May- June)
Cyprinidae	Emerald Shiner	Notropis atherinoides	Coolwater	Summer (June-August)
	Fallfish	Semotilus corporalis	Coolwater	Spring (May- June)
	Fathead Minnow	Pimephales promelas	Warmwater	Spring (May- August)
	Golden Shiner	Notemigonus crysoleucas	Coolwater	Summer (June-August)
	Northern Redbelly Dace	Chrosomus eos	Coolwater	Spring- summer (May- July)
	Spottail Shiner	Notropis hudsonius	Coolwater	Spring (May- June)
Esocidae	Muskellunge	Esox masquinongy	Warmwater	Spring (April- May)
Fundulidae	Banded Killifish	Fundulus diaphanus	Coolwater	Summer (June-August)

Family	Common Name	Scientific Name	Thermal Regime	Spawning Season		
Gasterosteidae	Brook Stickleback	Culaea inconstans	Coolwater	Spring- summer (May- July)		
Ictaluridae	Brown Bullhead	Ameiurus nebulosus	Warmwater	Spring (May- June)		
Lotidae	Burbot	Lota lota	Coldwater	Winter (January- March)		
	Iowa Darter	Etheostoma exile	Coolwater	Spring (April- June)		
	Johnny Darter	Etheostoma nigrum	Coolwater	Spring (May- June)		
Percidae	Logperch	Percina caprodes	Warmwater	Spring (May- June)		
	Walleye	Sander vitreus	Coolwater	Spring (April- June)		
	Yellow Perch	Perca flavescens	Coolwater	Spring (April- May)		
Percopsidae	Trout-Perch	Percopsis omiscomaycus	Coldwater	Spring- summer (May- August)		
Salmonidae	Lake Herring	Coregonus artedi	Coldwater	Fall (November- December)		
Umbridae	Central Mudminnow	Umbra limi	Coolwater	Spring (April- May)		
Note: Fish species listed under OMNR 2012 obtained from the Aquatic Resource Area Survey						

Note: Fish species listed under OMNR 2012 obtained from the Aquatic Resource Area Survey (OMNR, 2012) .Fish species spawning season obtained from the *Ontario Freshwater Fishes Life History Database* (Eakins, 2019).


Appendix F Site Plan

PROPOSED 2 STOREY COTTAGE (COMMERCIAL) PIGEON LAKE PROPERTY LINE/EDGE OF WATER \neg



DIMENSIONS	FRONT SETBACK FROM WATER	REAR SETBACK
12.2m X 7.6m	10.2m	38.9m
12.2m X 7.6m	12.7m	35.1m
12.2m X 7.6m	10.4m	32.2m
12.2m X 7.6m	10.7m	32.9m
12.2m X 7.6m	12.0m	24.6m
15.5m X 12.0m	18.0m	-
15.4m X 4.8m	0.5m	_

EXISTING BUILDING	AREA	SETBACK FROM WATER
BLDG A	40.8m²	15.9m
BLDG B	41.3m²	12.6m
BLDG C	40.9m²	9.6m
BLDG D	40.9m²	9.4m
BLDG E	51.7m²	6.8m
BLDG F	42.0m²	8.3m
BLDG G	41.7m²	6.0m
BLDG H	46.1m²	3.9m
BLDG I	18.1m²	2.9m
BLDG J	36.9m²	12.2m



Drawn By: M.B.	SCALE: Horz. 1:300 Vert	-
Designed By: M.B.	Plot Date: JANUARY 25, 202	21
Checked By: M.S.	Project No.: 85099	Sht. No.:
Engineer: ———	Dwg File No.:85099 — SP	-



ghd.com

